Late Pliocene Greenland – The Kap København Formation in North Greenland

SVEND FUNDER, OLE BENNIKE, JENS BÖCHER, CARSTEN ISRAELSON, KAJ STRAND PETERSEN & LEIFUR A. SÍMONARSON



Funder, S, Bennike, O., Böcher, J., Israelson, C., Petersen, K.S. & Símonarson, L. A. 2001–11–24: Late Pliocene Greenland – The Kap København Formation in North Greenland. *Bulletin of the Geological Society of Denmark*, Vol. 48, pp. 117–134. Copenhagen.

https://doi.org/10.37570/bgsd-2001-48-06

The Kap København Formation, North Greenland, is a 100-m thick succession of predominantly shallow marine nearshore sediments, dated to c. 2.4 ma. The abundant well preserved remains of mosses, land plants, foraminifers, ostracodes, insects, cladocers, molluscs, and a few vertebrates enable a detailed reconstruction of terrestrial and marine environments and climate. The sediments indicate a complex sea-level history implying combined glacioisostatic and -eustatic control. This is supported by the faunal and floral development from arctic to subarctic and boreal conditions, and the record probably reflects the demise of the first major Cenozoic ice sheet, the Praetiglian, over the area, and the onset of the succeeding Tiglian A interglacial. The record ends with the attainment of the interglacial sea-level highstand and climate optimum when forest tundra reached the world's northernmost coasts. It is inferred that the duration of sedimentation was a half obliquity cycle, i.e. 20,000 yr, at the most.

Keywords: Pliocene, Praetiglian, Tiglian, palaeoenvironments, sea-level change, Greenland

S. Funder [svf@savik.geomus.ku.dk], Geological Museum, Øster Voldgade 5-7, DK-1350 Copenhagen K, Denmark. O. Bennike, Geological Survey of Denmark and Greenland, Thoravej 8, DK-2400 Copenhagen NV, Denmark. J. Böcher, Zoological Museum, University of Copenhagen, Universitetsparken 15, DK-2100, Copenhagen Ø, Denmark. C. Israelson, Statens Institut for Strålehygiejne, Knapholm 7, DK-2730 Herlev, Denmark. K.S. Petersen, Geological Survey of Denmark and Greenland, Thoravej 8, DK-2400 Copenhagen NV, Denmark & L. A. Símonarson, Science Institute, University of Iceland, Dunhaga 3, 107 Reykjavík, Iceland. 14 May 2001.

Since its discovery in 1979 the Upper Pliocene Kap København Formation at 82°30′ N in Peary Land, North Greenland (Fig. 1), has yielded an insight into the early Arctic environment that is unparrelled in its richness of detail. The present paper gives an overview of the results. We suggest, based on the sedimentary succession, climate development, and dating evidence that the sedimentation was controlled by glacioisostasy/eustasy and reflects the melting of the Praetiglian ice sheets and the beginning of the succeeding Tiglian A interglacial, i.e. the duration of the record is no longer than 20,000 years.

Appendix 1 lists remains of terrestrial and marine organisms found in the sediments. Appendix 2 presents new analyses of 87Sr/86Sr in mollusc shells, giving evidence of local hydrology.

Historical

Sighted from afar and named in 1907 by a sledge party during the Danmark Expedition, the area around Kap København has a research record that is surprisingly rich for one of the world's most inaccessible areas. The first scientist to visit the area was Lauge Koch, who during his sledge-journey around Greenland's northern tip in 1921, on a bright day spent several hours triangulating and making observations from the top of one of the highest of the hills that characterise the area. A result of this was a sketch showing the hills as terminal moraines, which he believed to represent the ultimate northern extension of the Inland Ice – i.e. the ice sheet never reached the northern tip of Greenland. This sketch was published repeatedly over the next ten years, and the ideas agreed on by later visitors, who were equally impressed by the sizeable hills (Koch 1925, Troelsen 1952, Davies 1963). As a consequence, until recently standard textbook maps

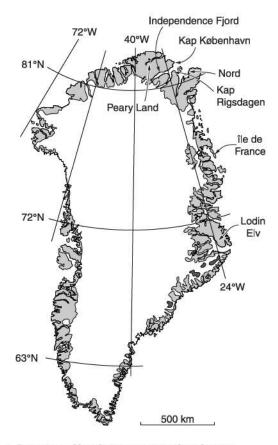


Fig. 1. Location of localities mentioned in the text

of maximum worldwide glaciation have often showed the northern tip of Greenland jutting out from under the ice cover. Koch also noted the driftwood found among the hills.

When GGU (Geological Survey of Greenland, now part of GEUS) initiated its major geological mapping project in North Greenland, the Kap København area was scheduled as one of many 2-persons/5-days camps, and visited in late July 1979. It soon appeared that the large hills were not moraines but erosional remnants of a once thick and continuous cover of nonglacigene aquatic sediments over the coastal plain at the northeast corner of Independence Fjord and the Greenland Sea. Since only a thin bed of till capped them, the aquatic sediments were considered to be last interglacial (Funder & Hjort 1980, Fredskild & Røen 1982).

The area was visited again in 1980, but the major investigation was in 1983 when six scientists stayed for one month in the area. One of the most spectacular finds came shortly before the end of the field season when cones, needles, and twigs of conifers were found in a lens of organic detritus, showing that the wood came from indigenous trees. Shortly afterwards, Feyling-Hanssen using foraminifer faunas was able

to show that the previous age estimate was much too young, and the age was within the "Plio-Pleistocene" (c. 1.7-2.5 ma, Funder et al. 1985, Feyling-Hanssen 1990). Follow-up field work in 1986 concentrated on the sites with tree remains, and this was our last visit to the area (Bennike & Böcher 1990). Since then, painstaking work by many experts concentrated on analyses of the fossil content of the collected samples. This has resulted in a large number of papers centred on a series of monographs on foraminifers (Feyling-Hanssen 1990), vascular plants (Bennike 1990), ostracodes (Brouwers et al. 1991, Penney 1993), insects (Böcher 1995), and marine molluscs (Símonarson et al. 1998).

The sedimentary succession, sealevel-change

The Kap København Formation is a ca. 100-m thick succession of sand and clay, locally with abundant organic detritus. The sediments cover the coastal plain along a 30-40 km stretch of coastline, extending up to 10 km inland (Fig. 2). They rest conformably on till, observed at two localities (localities 7 and 39, Fig. 2), and are also overlain by till, although this is thin and discontinuous. To the north The Kap København Formation is separated from the mountain area of Kim Fjelde by a younger flood plain along the Ladegårdså stream. The south western outcrop boundary is also erosional, eroded by a later glacier in Independence Fjord, while the extension to the east is uncertain owing to poor exposure. The glacier advance that laid down the covering till was probably also responsible for the large scale folding and thrusting of the sediments. The stratigraphy is further obscured by large scale synsedimentary slumping, especially in the organic-rich units B1 and B3 (Funder et al. 1984).

Within the area of the Kap København Formation more than 150 exposures, ranging from 1 to c. 100 m in thickness, have been studied and numbered, and these numbers have been used in all post-1983 publications (Fig. 2). The thickest and lithologically most varied succession is the type section (locality 50, Fig. 2). This was the first exposure to be discovered, and it has since been used as a master for the sedimentation history in the whole area (Fig. 3). The numerous other sites have been correlated to this by lithology (Bennike 1990, Símonarson et al. 1998), based on the assumption that the sedimentary successions all represent the same history of sea-level change (Fig. 3). However, the dislocation of the sediments makes correlation within the area difficult, and several models could fit the observations. The model presented here

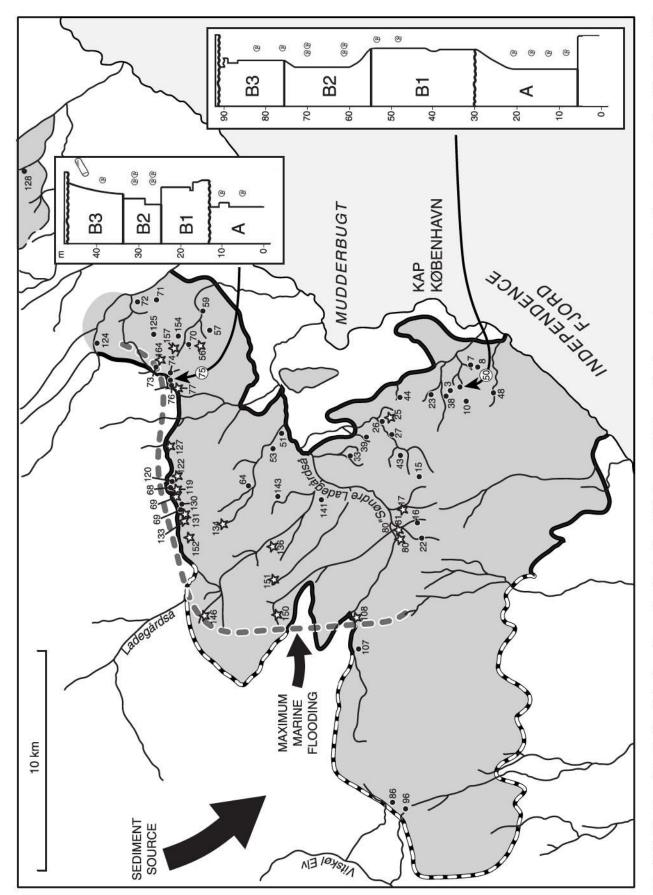


Fig. 2. Distribution of the the Kap København Formation (shaded), and lithology and thickness of an inner and an outer coast sediment succession (localities 75 and 50). Numbered localities have been mentioned in previous publications (Feyling-Hanssen 1990, Bennike 1990, Böcher 1995, Símonarson et al. 1998). Asterisks mark occurrence of driftwood (from Bennike 1990).

Funder et al.: The Upper Pliocene Kap København Formation · 119

aims at combining sedimentological, biological and dating evidence (Fig. 3).

The succession is divided into two members, the predominantly clayey member A and the predominantly sandy member B, which at all localities are separated by an erosional boundary (Fig. 3). Member A is bounded at its base by a deglacial flooding surface (immediate attainment of highstand by the collapse of a marine-based glacier), followed by up to 50 m thick laminated mud. At locality 50 the laminated mud is coarsening upwards into horizontally laminated sand (Símonarson et al. 1998). This succession is similar to Holocene marine successions found in all parts of Greenland and is interpreted to be glaciomarine, formed during isostatic rebound.

The overlying 40–50 m thick member B is dominated by horizontally laminated sand, but a fine grained interval in the middle at most sites allows distinction between three units, B1, B2, and B3. The lowest unit, B1, begins with truncated sets of low angle cross stratified sand, interpreted as foreshore facies (Figs 19 and 20 in Bennike 1990), this is overlain by a fining upwards succession of horizontally laminated sand indicating increasing water depth. This trend continues into the fine grained unit B2, which is dominated by silt. This unit attains its maximum thickness, 20 m, in the coastal area. Here it is composed of massive heavily bioturbated mud, while further inland the thickness is only 2 m, and the sediments are fine laminated silt and fine sand (Fig. 2). With a gradational transition unit B2 is again overlain by the coarsening upwards horizontally laminated sand of unit B3. This unit contains abundant organic debris, notably layers of mosses and laminae of leaves and small twigs as well as wood. At most sites unit B3 has a thickness of c. 15 m, but the thickness may amount to 40 m.

From its lithological development member B is interpreted to reflect a period of sea-level rise beginning with transgression of the area at the base of unit B1 (Fig. 3). For most of the time sea-level rise and sedimentation kept pace, but for some time, marked by unit B2, the sea-level rise overtook the sediment supply and maximum water depth was attained. At locality 50 where all units are preserved the thickness of the marine sediments, c. 40 m, gives a minimum for the magnitude of relative sea-level rise. At the top of unit B3 the marine sediments are erosionally overlain by sand devoid of marine fossils, interpreted here as deltaic and indicating regression and incision.

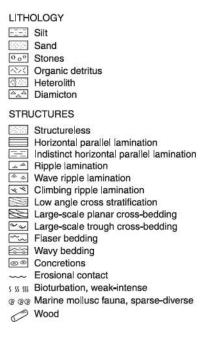
In areas within a radius of 10–15 km from Kap København sedimentary facies and fossil content in the exposures are sufficiently similar to allow reasonably certain correlation (Bennike 1990), even though the landwards decrease in thickness of unit B2 makes the differentiation between units B1 and B3 difficult

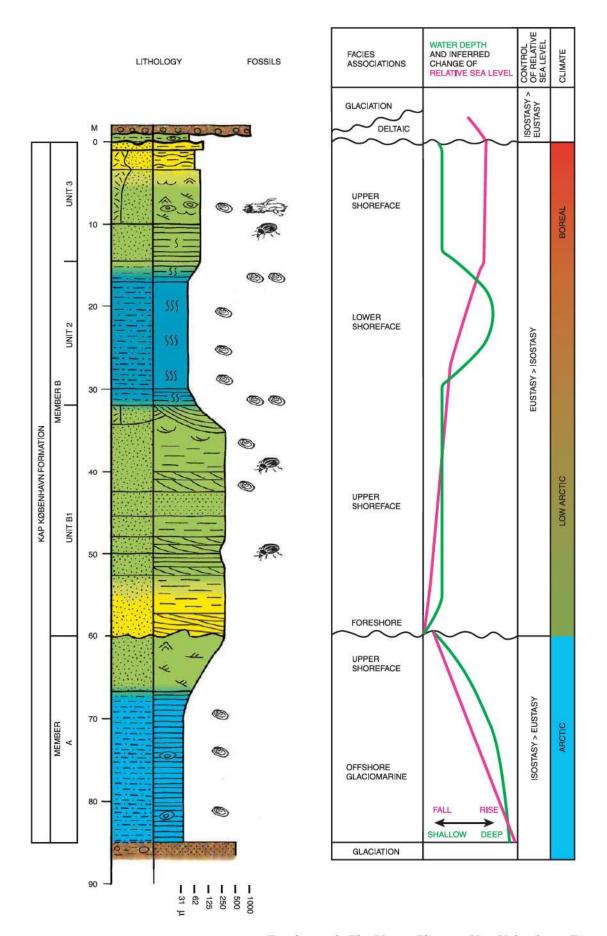
(Fig. 2). Maximum flooding is probably marked by the most landward appearance of driftwood in unit B3, which forms a line parallel to and 10–15 km inland from the present coast of Mudderbugt (Fig. 2).

Further away the facies change more and correlation is less certain. In the western part, the sediments are fluvial and devoid of primary fossils and heavily tectonised by overriding of a later glacier. The correlation with these sediments is based on the "allochthonous fauna" found at the base of the fluvial succession (see below), and the base of the fluvial sediments in the eastern part of the area (localities 96, 98) is correlated with members A and B, implying that the sediment source for the Kap København Formation was in the west, probably a predecessor of the present rivers Vitskøl Elv and Ladegårdså, which now drain a large area in inner Peary Land (Fig. 2).

On the eastern margin isolated localities (72 and 128) yield marine faunas with amino acid ratios similar to those from the central area, but with both marked faunal and floral similarities and dissimilarities to the central area. Different correlation schemes have been proposed for these occurrences (Feyling-Hanssen 1990, Brouwers et al. 1991). Using lithological criteria, we suggest that the sediments at loc. 72 belong to unit B2 and those at locality 128 to B3, and the faunal differences are due to variation in the local environments. An exposed section at Kap Rigsdagen

Fig. 3. Sedimentology and environmental development of the Kap København Formation. The composite section is based mainly on locality 50, but includes also evidence from other localities.





Funder et al.: The Upper Pliocene Kap København Formation · 121

on the other side of Independence Fjord (Fig. 1), also has amino acid ratios and some faunal and floral peculiarities similar to the Kap København Formation (Bennike 1989, Símonarson et al. 1998), and is correlated with it.

The sea-level history suggested here therefore comprises first a period of relative sea-level fall represented by member A (Fig. 3). This was followed by renewed sea-level rise and transgression, which again ended with sea-level fall (units B1, B2, B3). The inference is that the sedimentation began when an ice sheet over the area disintegrated and isostatic rebound caused a fall in relative sea level. Later, when the climate had changed to low arctic, eustatic sea level rise caused renewed transgression and while the climatic warming continued sea level rose until the melting of ice sheets on land came to an end and the interglacial highstand was achieved. At this time isostatic emergence again became dominant and the nearshore sedimentation changed to sediment bypass (Fig. 3). This pattern of sea-level change is characteristic for formerly glaciated areas where local deglaciation and isostatic emergence leads global eustatic sea-level rise (Boulton 1990, Lambeck & Chappell 2001), and is well known from ice-sheet marginal areas after the last ice age. A similar sequence of events has been proposed for the last interglacial in central East Greenland (Funder et al. 1998). An implication of this model is that the duration for the sedimentation of the Kap København Formation was much shorter than previously assumed, as discussed below.

Age

Símonarson et al. (1998) suggested that the Kap København Formation was deposited within the interval isotope stage 100–91, between 2.52 and 2.35 ma in the orbitally-tuned oxygen isotope record (Shackleton et al. 1995), and correlated with the Praetiglian-Tiglian A transition in NW Europe (Fig. 4, Van Kolfschoten & Gibbard 1998, Zagwijn 1998).

This age estimate was based on foraminifer faunas that point to a Plio-Pleistocene age (Feyling-Hanssen 1990), reversed palaeomagnetism in the fine-grained part of the sequence, supporting correlation with the Matuyama Chron (Abrahamsen & Marcussen 1986), and amino acid analyses of bivalve shells giving ratios that fit with this age (see below). However, these methods leave wide margins of uncertainty, and an important argument in favour of the c. 2.4 ma age estimate was the coincidence of species with last and first appearance datum at c. 2.5 ma. These species were especially ostracodes and small mammals,

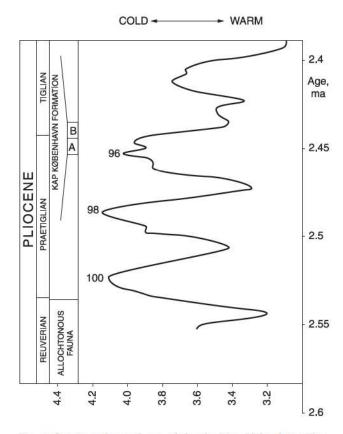


Fig. 4. Stratigraphy and age of the the Kap København Formation, compared with the orbitally tuned oxygen isotope record from ODP site 846, isotope stages 101-93 (Shackleton et al. 1995)

which were known from the Neogene of Alaska and Beringia (Repenning et al. 1987, Brouwers et al. 1991). However, McDougall (1995) questioned the accuracy in dating the first and last appearances of these little known animals, and suggested a much younger age for the Fishcreekian of Alaska.

The Fishcreekian is a likely correlative to The Kap København Formation and dated by similar techniques (Brigham-Grette & Carter 1992), and this uncertainty therefore also affects the dating of the Kap København Formation. However, there is still some evidence in favour of the 2.4 ma age. This comes from amino acid racemization in mollusc shells, even though the time resolution of this method is poor and does not allow precise dating (Wehmiller & Miller 2000). For the Kap København Formation 12 shells of Mya truncata and Hiatella arctica gave an average alloisoleucine:isoleucine ratio (aile:ile) of 0.135 ±0.032 in the total hydrolysate. Amino acid racemization is highly dependent on temperature, and with the age of 2.4 ma this would require an effective diagenetic temperature (EDT) of -14 ±1°C, when applying the Arrhenuis equation of Miller (1985). This estimate

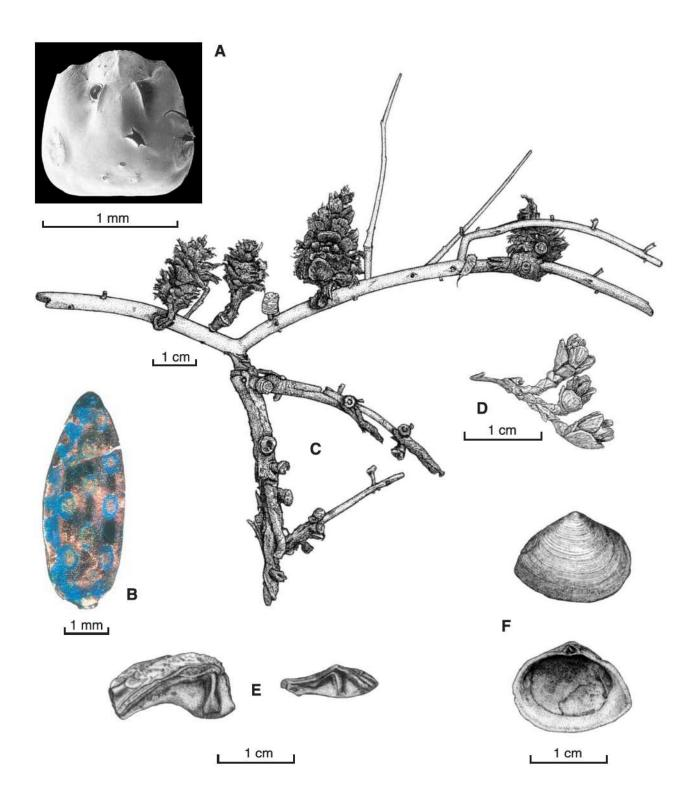


Fig. 5. Plant and animal remains from the Kap København Formation. A. Head of *Formica* sp., unit B3, loc. 77. Ants are not living in Greenland at present, and have not been found as fossils before. B: Elytron of the beetle *Elaphrus tuberculatus* with coloration preserved. Today the beetle lives on silt along large rivers. Unit B3, loc. 77. C: Twig of *Larix groenlandii*, Unit B3, loc. 127. The irregular branching testify to hard conditions. D: Twig of *Thuja occidentalis*, unit B3, loc. 122. *Thuja* prefers a humid climate with not too cold winters. Today it is not found at the northern treeline. E: *Arctica islandica* fragments from "allochthonous fauna", localities 10 and 33. F: *Macoma balthica*, unit B2, loc. 68. Strangely enough the finds at Kap København and its correlative the Fishcreekian of Alaska are the earliest record of this boreal brackish water bivalve. Sources: A, B: Böcher 1995. Photo G. Brovad. C, D: Bennike 1990. Drawing C. Rasmussen. E, F: Símonarson et al. 1998. Drawing C. Rasmussen

lends credibility to the 2.4 ma age because the calculated temperature is close to the present mean annual temperature of the area at -16° C. For the younger age of 1.7 ma, suggested by McDougall (1995) EDT would be $-12 \pm 1^{\circ}$ C.

Another, indication of the 2.4 ma age comes from the allochthonous fauna. This is an assemblage of heavily worn fragments of mollusc shells including the thermophilous Arctica islandica that is unknown from the in situ faunas (Fig. 5). The reworked fragments form a thin lag over the erosion surfaces above member A sediments. The uniformity of the fauna assemblage in all parts of the area indicates that it was reworked into member A from the same source, probably the same as the thermophilous foraminifers, which also occur in the glaciomarine sediment of member A (Feyling-Hanssen 1990). These include Cibicides grossa, a well-known representative of temperate benthic faunas until it became extinct at c. 2.5 ma (Fyles et al. 1998). The shell fragments in the allochthonous fauna have undergone at least two cycles of reworking and their temperature history must be different and more variable than that of the in situ shells in the Kap København Formation, as seen also in the large spread of ratios for these fragments, 0.250-0.143 for Hiatella arctica (Símonarson et al. 1998). Since reworking and exposure can only raise EDT, we consider the lowest aile:ile ratio as the most representative. This implies that there is no large age difference between the Kap København Formation and the allochthonous fauna, and the occurrence of Cibicides grossa shows that it is older than 2.5 ma and the Kap København Formation was deposited not long after this. Similar evidence is provided by the Sr-analyses, which show no significant difference between shells from the allochthonous fauna and from unit B (Appendix 2).

Therefore, we consider The Kap København Formation and the Fishcreekian as correlatives and slightly younger than the *Cibicides grossa* Zone (c. 2.5 ma), and we still find the age of c. 2.4 ma at the Praetiglian/ Tiglian boundary the most trustworthy. As discussed below, this age also satisfies the requirements to isostasy and eustasy recorded in the sediments. We correlate the allochthonous fauna with the Reuverian in northern Europe. This was the warm stage before the Praetiglian ice age, which ended at c. 2.6 ma (van Kolfschoten & Gibbard 1998). In the arctic it is known from the recently described Hvitland beds of northern Canada, which contain both *Cibicides grossa* and *Arctica* (Fyles et al. 1998).

Environments

The Kap København Formation contains both *in situ* marine and river-transported terrestrial fossils, but the proportion of marine and terrestrial are complementary. The deep-water facies (member A and unit B2) have a strong marine and a weak terrestrial signal. The opposite is true for the shallow water facies (units B1, B3), which have yielded a rich terrestrial record contained in beds of mosses, especially *Scorpidium* and *Drepanocladus*, which probably were torn from river banks and washed or blown to the foreshore with their content of seeds, leaves, and insect remains (Fig. 5). The content of fossils in each unit is listed in Appendix 1.

The boundaries between units are based on sealevel change and not strictly synchronous over the region. This is indicated by the thickness of the deepwater unit B2 as noted above, suggesting that the duration of deep water period decreased landwards (Fig. 2).

The environmental record starts with the deglacial member A. The laminated clay is devoid of terrestrial remains, and the marine macro- and microbenthos contain, as mentioned above, older reworked organisms and therefore give a mixed environmental signal. However, the sparse in situ molluscs indicate arctic conditions with high sedimentation rates (Símonarson et al. 1998). After this, member B's shoreface sand and bioturbated mud (unit B1 and lower B2) is in the central part of the area characterised by a low diverse Cyrtodaria-Portlandia assemblage. This is a close parallel to estuarine-arctic biocoenoses in coastal brackish waters of northern Siberia (Gukov 1996, Petryashov et al. 1999). Reduced salinity is also indicated by the ostracode fauna and Sr-analyses (Appendix 2). However, the upper shoreface sediments at inland localities contain a littoral fauna with abundant Macoma balthica (Fig. 5) similar to present conditions at the subarctic-arctic boundary such as the Baydarats Gulf in western Siberia (Filatova & Zenkevich 1957, Kucheruk et al. 1998), showing that sea surface temperatures had risen to warmer than present. The Cyrtodaria-Portlandia biocoenosis may thrive under permanent sea ice cover, whereas the Macoma balthica biocoenosis requires seasonally open water.

At the same time the land became covered by rich dwarf shrub heaths with abundant *Betula nana*, *Vaccinium uliginosum* and *Empetrum nigrum*, similar to present conditions in Greenland c. 500 km to the south of Kap København. Trees and shrubs were as yet absent, except for the extinct shrub *Myrica arctogale* (Bennike 1990). Low arctic conditions are indicated also by the insect fauna reflecting dry climate in the early part of the interglacial (Böcher 1995).

The culmination of ecosystem diversity was reached together with the sea-level highstand (upper unit B2 and B3), as is usually the case in an interglacial. Trees now reached the shores of the Arctic Ocean, 1000 km to the north of the world's northernmost trees today. The cones, twigs, seeds, leaves and wood show that there were five species of trees (Bennike 1990). Dominant was the extinct Larix groenlandii (Fig. 5), accompanied by Thuja occidentalis, Picea mariana, Betula alba, and Taxus. In between the trees were tall shrubs of Cornus, Salix, Myrica, Viburnum, and Alnus. Also the insects testify to forest tundra conditions with 14% of the identified species being more or less obligate forest species. Among them the carpenter ant, Camponotus herculeanus, living in shaded forests and nesting in rotten stumps and logs (Böcher 1995).

The mammals which lived in this environment have unfortunately left only very few traces: remains of *Lepus* and *Hypolagus*, hare droppings and remains of *Aphodius* beetles, which live in and from mammalian dung (Bennike 1990, Böcher 1995).

However, the trees in the tundra were small, slow growing, and stunted, and the area was at the tree line, with trees growing only on favourable spots in an area dominated by heath (Bennike 1990). Both insects and plants indicate that now the climate had changed to humid.

Although the marine fauna also peaked in this interval, the change is less impressive. Among the "warm" newcomers were Nucula nucleus, Rissoa parva, and Pseudosetia turgida, and at the foreshore Macoma balthica was still abundant. The low diversity of the fauna may to some extent reflect reduced salinity. However, the find of only a single individual of the gregarious Mytilus edulis underlines the fact that the marine environment was still quite cool, and the shores of Northeast Greenland were probably washed by cold Polar water from the East Greenland Polar Current as they are today.

At one locality (no. 17), unit B3 possibly attains a thickness of 40 m, and the plant remains in the upper parts may indicate a cooling and return to heath conditions (Bennike 1990), but at all other localities the record stops in the forest-tundra period, indicating that regression and sediment bypass began at this time, as also seen in the record of ice sheet marginal areas during later interglacials.

In conclusion, both the terrestrial and marine records show that changes in relative sea-level were accompanied by a development from cold to warmer conditions typical of an interglacial, but the change on land was much more spectacular than in the shallow marine environment. On land there was change from arctic to boreal, while the shallow water ecosystems changed from arctic to arctic with subarctic ele-

ments. The record ends with the attainment of sealevel highstand and of optimal diversity of the ecosystems.

Climate

Bennike (1990) and Böcher (1995) discussed the terrestrial climate on the basis of plants and insects, while Brouwers et al. (1991) and Símonarson et al. (1998) dealt with the coastal water temperatures from ostracodes and molluscs. This has lead to a variety of temperature estimates, especially for the summer warmth during the climate optimum both on land and in the sea (Table 1). The variability lies especially in the values derived from insects and ostracodes, and is not only between sites and samples, but also within single samples (Brouwers et al. 1991, Böcher 1995). When statistical methods such as MCR (Mutual Climatic Range method) and transfer functions are applied to the faunas, two distinctly different temperature regimes may be found in the same sample, an arctic and a boreal, with no mutual species-overlap today. The derived summer temperatures may reach 19° and 18° for land and sea - comparable to the warmtemperate southern Europe today. These temperatures are unrealistic when compared to the general fauna and vegetation and the exercise shows that the statistical methods cannot be used on Neogene Arctic land and shallow water faunas, and underline the no-analogue character of the fauna and flora, as noted by Brouwers et al. (1991).

The values in Table 1 are based on the general assessment of the flora and fauna. As noted above, the stunted and slow growing trees indicate tree-line conditions with mean temperatures for the warmest month of c. 10°, and both *Thuja* and *Taxus* are sensitive to cold winters with mean temperatures below –17° (Bennike 1990). This range, from c. 10 to –17°, does not exclude permafrost in the area, which may occur when mean annual temperatures are below –4 – –5°C. Incorporation in permafrost shortly after burial seems to be a prerequisite for the extraordinary preservation of delicate insect and plant remains, which is so unique in the Kap København Formation.

Both plants and insects indicate that precipitation at the climate optimum was in excess of 500 mm/yr and snow fall during the winter was heavy, as seen from the branch-structure of the trees (Bennike 1990). However, there are also insects and plants from more arid climates, possibly coming from interior parts of the area (Böcher 1995). The temperature records show that the most marked deviation from present climate was the much milder winters.

We consider the shallow marine benthic fauna to reflect sea surface temperatures. Modern equivalents to the mollusc fauna indicate an annual range from c. 0° to c. 3–5° and 8–9 months sea ice coverage (Zenkevitch 1963, Símonarson et al. 1998). Higher summer temperatures may have been attained locally in areas with large supply of river runoff.

Other Greenland sites

Foraminifer faunas in the Lodin Elv Formation on Jameson Land contain *Cibicides grossa* and *Cassidulina teretis* suggesting that it is older but overlapping with the Kap København Formation (Fig. 1, Feyling-Hanssen et al. 1983). This site has only been visited briefly in 1978, and the age is in need of verification by modern methods.

On Île de France marine sediments have yielded amino acid ratios indicative of considerable age (Landvik 1994), and a mollusc fauna containing *Arctica islandica* (Bennike & Weidick 1998). Although there are faunal similarities (*Nucula nucleus, Trichotropis bicarinata*), the differences seem more prominent, and these deposits are probably older than the Kap København Formation.

In northern Greenland, driftwood with non-finite ¹⁴C-age has been encountered at a number of sites, reworked into younger sediments (Bennike 1998, 2000). Narrow growth rings indicate tree-line conditions, and from the species composition Bennike (1998) suggested an age of c. 3 ma for some of the wood.

Discussion

Naish (1997) and Pillans et al. (1998) demonstrated that in the Late Neogene and Early Pleistocene 6th order (41 kyr) glacioeustatic cycles was the dominant force in sea-level change. During the first period of major Cenozoic ice sheets (isotope stages 100-96) the glacioeustatic sea-level oscillations may have amounted to more than 100 m, and the melting of the Praetiglian ice sheets (isotope stage 96-95) probably caused sea-level to rise 78 ± 20 m or more (Naish 1997). We suggest that the Kap København Formation was laid down during this period, but the sea-level rise was to some extent compensated by isostatic rebound. A major Praetiglian ice sheet over northern Greenland is indicated also by the IRD (ice rafted detritus) record from the adjacent Fram Strait, which has one of its most distinct peaks at c. 2.5 ma (Thiede et al.

In the "41 kyr period" the ice volume/insolation relation was almost linear (Muller & McDonald 1997), and the deglaciation process and eustatic rise probably less abrupt than in later interglacials. We therefore estimate the duration of the sedimentation to have lasted a half obliquity cycle, i.e. 20,000 yr, at the most.

The duration of sedimentation of the Neogene marine sediments has rarely been discussed in earlier publications. However, in their correlation charts most authors assign durations of 100,000 yr or more to the Kap København Formation and its North American correlatives (Repenning et al. 1992, Brigham-Grette & Carter 1992, Penney 1993, McDougall 1995). Although not specifically discussed, an argument for this seems to lie in the foraminifer stratigraphy, which was engineered by Feyling-Hanssen (1976, 1990), and used for correlating sites in Alaska, Canada and Greenland (e.g. McDougall 1995, Fyles et al. 1998).

Table 1, Late Pliocene climate during the climate optimum (unit B3) of the Kap København, compared to the present

Evidence	Mean tempera- ture of warmest month, °C	Mean tempera- ture of coldest month, °C	Mean annual tempera- ture, °C	Precipita- tion, mm/yr	Conti- nuous perma- frost	Coastal sea surface tempera- ture, sum- mer, °C	Coastal sea surface tempera- ture, winter, °C	Duration of sea ice cover, months
Vegetation (Bennike 1990)	10-11	-1015		≥500				
Insects (Böcher 1995)	c. 15	c10						
Ostracodes (Brouwers et al. 1991)						9-12	-2	
Molluscs, analogy with present biota						4-5	≈0	8-9
This work	c. 10	c17	c4	≥500	probably	4-5	≈0	8-9
Now*	3	-31	-17	200	yes	0	0	12

^{*1961-1990} at Nord, 115 km SE of Kap København (Danish Meteorological Institute 2001)

This stratigraphy is based on speciation in response to Neogene-Pleistocene climatic cooling and considered to be circum arctic (Feyling-Hanssen 1990). In the Kap København Formation Feyling-Hanssen (1990) found six successive foraminifer zones in the fine grained Member A and unit B2. It is unlikely that this speciation and faunal evolution could have taken place in less than 20,000 yr. Also, Feyling-Hanssen (1990) found correlation between sites within the area difficult and suggested a temporal succession between sites, which from their lithology and other fauna remains would have been thought to be contemporaneous. The longer duration implied by these data would call for a more complex model of the local sedimentation, comprising successive phases of incision and infilling with similar sedimentary facies. Although no signs of this have been discovered in the field it is certainly a possibility, which cannot be ruled out and should be considered in future fieldwork. However, four of the foraminifer zones occur in one section (locality 50). In this section sediments as well as faunas and floras reflect major climatic and environmental change over time, and we suggest that the succession of foraminifer faunas could reflect this and not evolution. Local variations in depth and salinity could possibly also explain the faunal differences between sites within the area, as indicated by the mollusc faunas.

On balance, therefore, we find the arguments for a short duration stronger than those against it, and favour an estimate of less than 20,000 years for the Kap København Formation.

Greenland in the Late Pliocene

By extrapolation and imagination the inferred climatic parameters can be used to paint a picture of Greenland's appearance at the climate optimum of the Kap København Formation (Fig. 6). The topographical base is Letréguilly et al.'s (1991) map of the subglacial topography after isostatic relaxation. The north-south climatic gradient is calculated by comparison with terrestrial data from the Tiglian of northern Europe (Zagwijn 1974, Pross et al. 2000), and the general distribution of vegetation and lapse rate are based on present-day conditions.

With summer temperatures of more than 10°C at Greenland's northern tip it is inconceivable that the Greenland ice sheet could have existed at the peak of the interglacial warmth (Letréguilly et al. 1991), and Greenland is envisaged as a land of boreal forests with heaths and tundra on the uplands. Along the mild and humid western coast and in the lowlands around



Fig. 6. Greenland in the Late Pliocene, based on information from The Kap København Formation and seismics and borings along the coasts. (From Funder 1996)

the large river draining into Disko Bugt there were possibly deciduous forests, but the high mountains in humid south-east Greenland may well have been covered by local ice caps. Coring off the shelf has shown that this area has a glaciation record going back into the Late Miocene (Larsen et al. 1994).

The reconstruction shows Greenland as a fjord country already at this early time, implying that active glaciers had been eroding the country long before. This is based on the location of the Kap København Formation and the Kap Rigsdagen occurrence

on both sides of Independence Fjord, showing that the fjord or at least an embayment existed here. Similar evidence has been obtained from Scoresby Sund where Pliocene marine sediments occur at the side of the fjord, a good distance from the outer coast (Feyling-Hanssen et al. 1983). Also, seismic work along the east coast of Greenland has indicated northern Greenland as a nucleus for northern hemisphere glaciation with glaciers coming down to the sea as early as the Middle Miocene at 14 ma (Thiede et al. 1998), and "middle sized ice sheets" reaching the shelf margin at several stages during the Early Pliocene (Solheim et al. 1998, Channell et al. 1998, Clausen 1998, Butt et al. in press).

Acknowledgement

The finding of the Kap København Formation is only one of the many surprising results that came out of GGU's (Geological Survey of Greenland, now incorporated into GEUS) geological mapping in North Greenland. The heavy task as expedition leader in this inhospitable and remote region fell on Niels Henriksen. Without his efficient and benign handling of the logistics and his never failing interest also in this aspect of geology, the Kap København Formation would probably still lie undiscovered. Over the past 20 years the study of the Kap København Formation has received persistent and generous support both for logistics and laboratory work not only from GGU, but also from The Carlsberg Foundation. The Danish Air Force, the personnel on Station Nord, and the SIRIUS sledge patrol have made transportation and other facilities available. Nanna Noe-Nygaard and John Anderson gave valuable comments on the manuscript, and Lisa Bellhage and Bent Knudsen performed the artwork.

References

- Abrahamsen, N. & Marcussen, C. 1986: Magnetostratigraphy of the Plio-Pleistocene Kap København Formation, eastern North Greenland. Physics of the Earth and Planetary Interiors 44, 53–61.
- Bennike, O. 1989: *Trichotropis bicarinata* (Gastropoda) from the Plio-Pleistocene Kap København Formation, new to the fossil fauna of Greenland. Mededelingen van de Werkgroep voor Tertiaire en Kwartaire Geologie 26, 137–143.
- Bennike, O. 1990: The Kap København Formation: Stratigraphy and palaeobotany of a Plio-Pleistocene sequence in Peary Land, North Greenland. Meddelelser om Grønland, Geoscience 23, 85 pp.

- Bennike, O. 1998: Late Cenozoic wood from Washington Land. Geological Survey Bulletin 180, 155–158.
- Bennike, O. 2000: Notes on the late Cenozoic history of the Washington Land area, western North Greenland. Geological Survey Bulletin 186, 29–34.
- Bennike, O. & Böcher, J. 1990: Forest-tundra neighbouring the North Pole: plant and insect remains from the Plio-Pleistocene Kap København Formation, North Greenland. Arctic 43, 331–338.
- Bennike, O. & Weidick, A. 1998: Observations on the Quaternary geology around Nioghalvfjerdsfjorden, eastern North Greenland. Geology of Greenland Survey Bulletin 183, 57–61.
- Boulton, G.S. 1990: Sedimentary and sea-level changes during glacial cycles and their control on glacimarine facies architecture. In Dowdeswell, J. & Scourse, J.D. (eds) Glacimarine environments, processes and sediments. Geological Society Special Publications 53, 15–52.
- Böcher, J. 1995: Palaeoentomology of the Kap København Formation, a Plio-Pleistocene sequence in Peary Land, North Greenland. Meddelelser om Grønland, Geoscience 33, 82 pp.
- Brigham-Grette, J. & Carter, L.D.: 1992: Pliocene marine transgressions of northern Alaska: circumarctic correlation and paleoclimatic interpretations. Arctic 45, 74–89.
- Brouwers, E.M., Jørgensen, N.O. & Cronin, T.M. 1991: Climatic significance of the ostracode fauna from the Pliocene Kap København Formation, North Greenland. Micropaleontology 37, 245–267.
- Butt, F.A., Elverhøi, A., Forsberg, C.F. & Solheim, A. in press: Evolution of the Scoresby Sund fan, East Greenland – evidence from ODP Site 987. Norsk Geologisk Tidsskrift.
- Channell, J.E.T., Smelror, M., Jansen, E., Higgins, S.M., Lehman, B., Eidivin, T. & Solheim, A. 1999: Age models for glacial fan deposits off East Greenland and Svalbard (sites 986 and 987). Proceedings of the Ocean Drilling Program Scientific results 162, 149–166.
- Clausen, L. 1998: The southeast Greenland glaciated margin: 3D stratal architecture of shelf and deep sea. Geological Society of London, Special Publications 129, 173–203.
- Danish Meteorological Institute 2001: Klimanormaler Grønland. http://www.dmi.dk/vejr/gron/index.html
- Davies, W.E. 1963: Glacial geology of northern Greenland. Polarforschung 5, 94–103.
- Farrell, J.W., Clemens, S.C. & Gromet, L.P. 1995: Improved chronostratigraphic reference curve of late Neogene seawater 87Sr/86Sr. Geology 23, 403–406.
- Feyling-Hanssen, R.W. 1976: A Mid-Wisconsinan interstadial on Broughton Island, Arctic Canada, and ist foraminifera. Arctic and Alpine Research 8, 161–182.
- Feyling-Hanssen, R.W. 1990. Foraminiferal stratigraphy in the Plio-Pleistocene Kap København Formation, North Greenland. Meddelelser om Grønland, Geoscience 24, 32 pp.
- Feyling Hanssen, R.W., Funder, S., and Petersen, K.S. 1983: The Lodin Elv Formation, a Plio-Pleistocene occurrence in Greenland, Bulletin of the Geological Society of Denmark 31, p. 81–106.
- Filatova, Z.A. & Zenkevich, L.A. 1957: Kolichyestvyennoye raspryedyelyeniye donnoy fauny Karskogo Morya. Trudy Vsyesoyoznogo Gidroviologichyeskogo Ovtsyestva 8, 3–68. Akademiya Nauk SSSR, Moskva. [in Russian].
- Fredskild, B. & Røen, U. 1982: Macrofossils in an interglacial

- peat deposit at Kap København, North Greenland. Boreas 11, 181–185.
- Funder, S. 1996: Et anderledes klima. Varv 1996, 107-125.
- Funder, S., Abrahamsen, N., Bennike, O. & Feyling-Hanssen, R.W. 1985: Forested Arctic: Evidence from North Greenland. Geology 13, 542–546.
- Funder, S., Bennike, O., Mogensen, G.S., Noe-Nygaard, B., Pedersen, S.A.S. & Petersen, K.S. 1984: The Kap København Formation, a late Cainozoic sedimentary sequence in North Greenland. Rapport Grønlands geologiske Undersøgelse 120, 9–18.
- Funder, S. & Hjort, C. 1980: A reconnaissance of the Quaternary geology of eastern North Greenland. Rapport Grønlands geologiske Undersøgelse 99, 99–105.
- Funder, S., Hjort, C., Landvik, J.Y., Nam, S.I., Reeh, N. & Stein, R. 1998: History of a stable ice margin – East Greenland during the Middle and Upper Pleistocene. Quaternary Science Reviews 17, 77–125.
- Fyles, J.G., McNeil, D.H., Matthews, J.V., Barendregt, R.W., Marincovich, L., Brouwers, E., Bednarski, J., Brigham-Grette, J., Ovenden, L.E., Miller, K.G., Baker, J. & Irving, E. 1998: Geology of Hvitland beds (Late Pliocene), White Point lowland, Ellesmere Island, Northwest Territories. Geological Survey of Canada Bulletin 512, 35 pp.
- Gukov, A.Yu. 1996: Bottom biocoenoses of the marine part of Lena-Delta Reserve. Biologiya Morya Vladivostok 22, 267– 270. [In Russian with English summary].
- Israelson, C. & Buchardt, B. 1999. Strontium and oxygen isotopic composition of East Greenland rivers and surface waters: implication for palaeoenvironmental interpretation. Palaeogeography, Palaeoclimatology, Palaeoecology 153, 93–104.
- Koch, L. 1925: The geology of North Greenland. American Journal of Science 5, 9, 271–285.
- Kucheruk, N.V., Mokievsky, V.O. & Denisov, N.E. 1998: Macrobenthos of the sea shore zone in the southwestern part of the Kara Sea. Okeanologiya 38, 92–101 [In Russian with English summary].
- Lambeck, K. & Chappell, J. 2001: Sea-level through the last glacial cycle. Science 292, 679–685.
- Landvik, J.Y. 1994: The last glaciation of Germania Land and adjacent areas, northeast Greenland. Journal of Quaternary Science 9, 81–92.
- Larsen, H.C., Saunders, A.D., Clift, P.D., Beget, J., Wei, W., Spezzaferri, S. & ODP Leg 152 Scientific Party 1994: Seven million years of glaciation in Greenland. Science 264, 952– 955
- Letréguilly, A., Huybrechts, P. & Reeh, N. 1991: Steady-state characteristics of the Greenland ice sheet under different climates. Journal of Glaciology 37, 149–157.
- Miller, G.H. 1985: Aminostratigraphy of Baffin island shellbearing deposits. In Andrews, J.T. (ed.) Quaternary environments, Eastern Canadian Arctic, Baffin Bay and western Greenland, 394–427. Boston: Allen & Unwin.
- McDougall, K. 1995: Age of the Fishcreekian Transgression. Palaios 10, 199–220.
- Mogensen, G.S. 1984: Pliocene or early Pleistocene mosses from Kap København, North Greenland. Lindbergia 10, 19–26.
- Muller, R.A. & MacDonald, G.J. 1997: Glacial cycles and astronomical forcing. Science 277, 215–218.
- Naish, T. 1997: Constraints on the amplitude of late Pliocene eustatic sea-level fluctuations: new evidence from the New

- Zealand shallow-marine sediment record. Geology 25, 1139–1142.
- Penney, D.N. 1993: Late Pliocene to Early Pleistocene ostracod stratigraphy and palaeoclimate of the Lodin Elv and Kap København formations, East Greenland. Palaeogeography, Palaeoclimatology, Palaeoecology 101, 49–66.
- Petryashov, v.V., Sirenko, B.I., Golikov, A.A., Novozhilov, A.V., Rachor, E., Piepenburg, D. & Schmid, M.K. 1999: Macrobenthos distribution in the Laptev Sea in relation to hydrology. In Bauch, H.A, Dmitrenko, I.A., Eicken, H., Hubberten, H.-W., Melles, M., Thiede, J. & Timokhov, L. A. (eds): Landocean systems in the Siberian arctic, dynamics and history, 169–189. Berlin: Springer.
- Pillans, B., Chappell, J. & Naish, T.R. 1998: A review of the Milankovitch climatic beat: template for Plio-Pleistocene sea-level changes and sequence stratigraphy. Sedimentary Geology 122, 5–21.
- Pross, J., Klotz, S. & Mosbrugger, V. 2000: Reconstructing palaeotemperatures for the Early and Middle Pleistocene using the mutual climatic range method based on plant fossils. Quaternary Science reviews 19, 1785–1799.
- Repenning, C.A. & Brouwers, E.M. 1992: Late Pliocene Early Pleistocene ecological changes in the Arctic Ocean Borderland. U. S. Geological Survey, Bulletin 2036, 37 pp.
- Repenning, C.A., Brouwers, E.M., Carter, L.D., Marincovich, L. & Ager, T.A. 1987: The Beringian ancestry of *Phenacomys* (Rodentia: Cricetidae) and the beginning of modern Arctic Ocean borderland biota. U.S. Geological Survey Bulletin 1687, 31 pp.
- Røen, U. 1988: Remains of early glacial Cladocera from North Greenland. Verhandlungen der Internationale Vereinigung von Limnologen 23, 845–847.
- Shackleton, N.J., Hall, M.A. & Pate, D. 1995: Pliocene stable isotope stratigraphy of site 846. Proceedings of the Ocean Drilling Program, scientific results 138, 337–353.
- Símonarson, L.A., Petersen, K.S. & Funder, S. 1998: Molluscan palaeontology of the Pliocene-Pleistocene Kap København Formation, North Greenland. Meddelelser om Grønland, Geoscience 36, 104 pp.
- Solheim, A., Faleide, J.I., Andersen, E.S., Elverhøi, A., Forsberg, C.E., Vanneste, K., Uenzelmann-Neben, G. & Channell, J.E.T. 1998: Late Cenozoic seismic stratigraphy and glacial geological development of the East Greenland and Svalbard-Barents Sea continental margins. Quaternary Science Reviews 17, 155–184.
- Thiede, J., Winkler, A., Wolf-Welling, Eldholm, O., Myhre, A.M., Baumannn, K.-H., Henrich, R. & Stein, R. 1998: Late cenozoic history of the Polar North Atlantic: results from ocean drilling. Quaternary Science Reviews 17, 185–208.
- Troelsen, J.C. 1952: Notes on the Pleistocene geology of Peary Land, North Greenland, Bulletin of the Geological Society of Denmark 12, 211–220.
- Van Kolfschoten, T. & Gibbard, P. 1998: The dawn of the Quaternary: an introduction. Mededelingen Nederlands Instituut voor Toegepaste Geowetenschappen TNO, 60, 13–17.
- Wehmiller, J.F & Miller, G.H. 2000: Aminostratigraphic dating methods in Quaternary geology. In Noller, J.S., Sowers, J.M. & Lettis, W.R. (eds) Quaternary geochronology. American Geophysical Union. AGU reference shelf 14, 187–223.
- Zagwijn, W. 1974: Variations in climate as shown by pollen analysis, especially in the Lower Pleistocene of Europe. Geological Journal Special Issue 6, 137–152.

Zagwijn, W. 1998: A century of stratigraphical research in the Tegelen-Reuver area of Limburg (The Netherlands). Mededelingen Nederlands Instituut voor Toegepaste Geowetenschappen TNO, 60 19-34.

Zenkevitch, L. 1963: Biology of the seas of the U.S.S.R. London: George Allen & Unwin, 955 pp.

Appendix 1

								Hedysarum sp.				X	
								Potentilla spp		~			
										X	X	X	
								Potentilla palustris (L.) Scop.		22	1940	X	
A 1: 1								Dryas octopetala L.		X	X	X	
Appendix 1								Rubus chamaemorus L.				X	
TT								Rubus arcticus L./saxatilis L.				X	
Plant and animal remains from the Van Vahen	ham	Eas	mati	on				Hippuris vulgaris L.			X	X	
Plant and animal remains from the Kap Køben					1	11		Erodium sp.				X	
Remains of plants, foraminifers, bryozoa								Cornus stolonifera Michx.				X	
cladocers, insects and vertebrates and their								Cornus canadensis L.				x	
tary units. Also the plants and molluscs a								Cornus sp. A				x	
molluscs of the "allochthonous fauna" are s	show	n. I	axa	mar	ked	with	h*	Menyanthes trifoliata L.		X	X	x	x
are extinct, all other are extant.								Viburnum cf. edule (Michx.) Raf.		-	^	X	^
Compiled from Bennike 1990, Brouwers et	al. 1	991,	Böc	her	1995	5, Fe	ey-						
ling-Hanssen 1990, Fredskild & Røen 1982								?Linaria sp.		625	Marie	x	
1993, Repenning et al. 1987, Røen 1988, Sín							-,	Potamogeton natans L.		X	X	X	
1) - Allochthonous fauna - 2) - Kap Rigsda								Potamogeton ct. perfoliatus L./					
1) Imochinorous munu 2) Imp regon	Ber.							richardsonii (Benn.) Rydb.				X	
Mombors and units	A	D1	DO	D2	11	21		Potamogeton cf. gramineus L.				X	
Members and units	A	DI	B2	D3	1)	2)	9	Potamogeton alpinus Balb.				X	
1924 (1920)								Potamogeton cf. vaginatus Turcz.		x	x	x	
PLANTS								Juncus sp.				x	
Thallophyta (Bennike 1990) Bacteria								?Luzula sp.				x	
Proactinomyces alni (Peklo) Krass				X						*	x	x	
Algae								Carex spp.		X	^		
Tolypella cf. nidifica (O. Müll.) A. Br.				X				Carex cf. chordorrhiza Ehrh.				X	
Fungi				7000				Sparganium angustifolium tp.				x	
Cennococcum geophilum Fries		X	X	X				Aracites globosa* (Reid & Reid) Bennike				X	
		^	^	1									
Bryophyta (Mogensen 1984)								FORAMINIFERA					
Cinclidium arcticum (B.S.G.) Schimp		X						(Feyling-Hanssen 1990)					
Cinclidium stygium Sw.								Ammodiscus cf. concinnus Kuznetzova			X		
Cyrtomnium hymenophylloides (Hüb.) T. Kor	٥.		X					Textularia cf. canaensis Bermudez	x				
Cyrtomnium hymenophyllum								Trochammina sp.			x		
(B.S.G) Holmen		X							x				
Distichum sp.				X				Quinqueloculina lamarckiana d'Orbigny					
Ditrichum flexicaule (Schwaegr.) Hampe				x				Quinqueloculina longa Gudina	X		X		
Drepanocldus exannulatus (B.S.G) Warnst.				x				Quinqueloculina obliquecamerata					
Mnium thomsonii Schimp.		X						Grigorenko	x				
Orthothecium sp.				X				Quinqueloculina parkeri (Brady)	x				
								Quinqueloculina seminulum (Linné)	x		X		
Plagiomnium medium ssp. curvatulum								Triloculina tricarinata d'Orbigny			X		
(Lindb.) T. Kop.		X						Pyrgo simplex (d'Orbigny)			X		
Polytrichum sp.				X				Pyrgo williamsoni (Silvestri)			x		
Scorpidium scorpiodes (Hedw.) Limpr.		X		X		X		Scutuloris pyriformis (Gudina)			x		
Sphagnum sp.		X						Miliolinella enoplostoma (Reuss)			^	x	
Pteridophyta (Bennike 1990)													
Selaginella selaginoides (L.) Link				X				Miliolinella subrotunda (Montagu)			X	X	
Gymnosperma (Bennike 1990)								Miliolinella valvulinaris (Reuss)			X		
Picea mariana (Mill.) B.S.P.				x				Guttulina austriaca d'Orbigny	X		X		
								Guttulina dawsoni Cushman & Ozawa			X		
Larix groenlandii Bennike*				x				Guttulina lactea (Walker & Jacob)	x				
Thuja occidentalis L.				X				Guttulina orientalis Cushman & Ozawa			X		
Taxus sp.				X				Guttulina roemeri (Reuss)	X		X		
Angiospermae (Bennike 1990)								Pyrolina cylindroides (Roemer)		X	x		
Nuphar lutea tp.				X				Globulina cf. granulosa Egger		X	x		
Ranunculus hyperborea tp.				X				Globulina inequalis Reuss		~	x		
Ranunculus cf. pallasii Schlecht		X		X									
Anemone sp.								Globulina minuta (Roemer)			X		
Papaver sect. Scapiflora Reichenb.				X				Pseudopolymorphina decora (Reuss)			X		
Betula nana L.		v	~					Pseudopolymorphina dollfussi					
		X	X	X				Cushman & Ozawa		X	X		
Betula alba L. s.l.				X				Polymorphina charlottensis Cushman			X		
Alnus cf. crispa (Ait.) Pursh.				X				Glandulina laevigata d'Orbigny			X		
Oxyria digyna (L.) Hill.		X	X	X				Esosyrinx curta (Cushman & Ozawa)			x		
Polygonum sp.				X				Cassidulina laevigata d'Orbigny	x				
Rumex acetosa L.		X		X				Cassidulina reniforme Nørvang	X	x	x	X	
Cerastium cf. arcticum Lge./alpinum L.				X				Cassidulina teretis Tappan*		^	^	^	
Stellaria sp.				x					X			202	
?Arenaria sp.				x				Cassidulina cf. teretis Tappan*				X	
Melandrium affine J. Vahl/angustiflorum				0				Stainforthia loeblichi (Feyling-Hanssen)			X		
				v				Eoponidella pulchella (Parker)		X			
(Rupr.) Walp.				X				Bucella frigida (Cushman)	X	X	X	X	
Viola sp.				X				Bucella hannai arctica Voloshinova			x		
Arabis cf. alpina L.			X					Bucella tenerrima (Bandy)		X	x	x	
Salix reticulata L.			?					Glabratella wirghtii (Brady)		2.7	835	x	
								0.11				959	

Members and units

Empetrum nigrum L. s.l. Sedum annuum L. Hedysarum sp.

Salix spp.
Myrica arctogale* Bennike
Arctostaphylos uva-ursi (L.) Spreng.
Cassiope tetragona (L.) D. Don
Ledum palustre L.
Andromeda polifolia L.

Oxycoccus palustris L. Vaccinium uliginosum L. microphyllum Lange

A B1 B2 B3 1) 2)

?

Members and units	A	B1	B2	В3	1)	100	2)	Members and units	A	B1	B2	ВЗ	1)	2)
Epistominella vitrea Parker Cibicides grossa Ten Dam & Reinhold*	x x	x	X					Pterygocythereis vannieuwenhuisei Brouwers 1987*			x	x		
Pullenia subcarinata (d'Orbigny)	^		x					D 1 11 1 1 1 111 (D 1 40(0)	X		^	^		
Melonis barleeanus (Williamson)	x		x	x						X	x	x		
Melonis eurocopsis (Todd)	x							Rabilimis septentrionalis (Brady, 1866)		x	x			
Haynesina matchigaricus (Voloshinova)	x	X	x					Robertsonites tuberculatus (Sars, 1866)		x	x	X		
Haynesina nivea (Lafrenz)		X	x	X				Sarsicytheridea bradii (Norman, 1865)			x	X		
Haynesina orbiculate (Brady)	X	X	X	X				Sarsicytheridea macrolaminata (Elofson 1939)				X	x	
Nonionella lobsannensis (Andreae)	X								X	X	X	X		
Astrononion gallowayi Loeblich & Tappan			X					Sarsicytheridea n. sp.			X			
Elphidium albiumbilicatum (Weiss)		X	X	X				Semicytherura complanata						
Elphidium asklundi Brotzen				X				(Brady, Crosskey & Robertson, 1874)			X			
Elphidium bartletti Cushman Elphidium excavatum (Terquem)	v	~	~	X X				Semicytherura sp. Semicytherura sp. 2			v	X		
Elphidium cf. excavatum (Terquem)	X	X	x	^				Tetracytheura sp. 2			x			
Elphidium funderi Feyling-Hanssen	x		^					renacymean sp.			~			
Elphidiella tumida Gudina,								CLADOCERS (Røen 1988)						
not Elphidiella groenlandica Cushman				x				Daphnia pulex Leydig				x		
Elphidium hallandense Brotzen			X					Simocephalus cf. vetulus				X		
Elphidium hughesi Cushman & Grant	X	X	X					Cerodaphnia cf. quadrangula				X		
Elphidium subglobosum (Voloshinova)	X							Bosmina longirostris (O.F. Müller)				X		
Elphidium ustulatum Todd*		X	X	X				Eurycercus glacialis Liljeborg				x		
Elphidiella gorbunovi (Stschedrina)		X	X	x				Alona cf. affiinis				X		
Elphidiella hannai (Cushman & Grant)	1441	X	X	X				Alona cf. guttata				x		
Elphidiella rolfi (Gudina & Polovova)	X	X	X	X				Alona cf. costata Alona cf. rectangula				X		
Globigerina pachyderma (Ehrenberg)				x				Alonella cf. excisa				X		
BRYOZOANS (Bennike 1990)								Pleuroxus cf. striatus				X		
Cristatella mucedo Cuvier, 1798		X		x				Chydorus sphaericus/arcticus				x		
OSTRACODES								INSECTS (Böcher 1995)						
(Brouwers et al. 1991, Penney 1993)								Carabidae						
Baffinicythere sp.			X					Trachypachus zetterstedtii (Gyllenhal, 1827)				X		
Bythocythere sp.	X							Nebria cf. rufescens (Ström, 1768)				X		
Cytheretta teshekpukensis Swain 1963	X		X	X				Nebria cf. nivalis (Paykull, 1790)				X		
Cytheromorpha macchesneyi								Opisthius richardsoni Kirby, 1837				X		
(Brady & Crosskey, 1871)	X	X	X	X				Notiophilus aquaticus (Linnaeus, 1758)		X		X		
Cytheromorpha cf. knikensis								Notiophilus cf. biguttatus (Fabricius, 1779)				X		
Forrester & Brouwers 1985 Cytheropteron champlainum Cronin 1981			X					Cicindela cf. hybrida Linnaeus, 1758				X		
Cytheropteron cf. montrosiense			X	X				Blethisa multipunctata (Linnaeus, 1758) Blethisa catenaria Brown 1944				X		
Brady, Crosskey & Robertson, 1874	x		x	x				Diacheila polita (Falderman, 1835)				x		
Cytheropteron cf. occultum								Diacheila matthewsi* Böcher 1995				x		
Whatley & Masson 1979			X					Elaphrus lapponicus Gyllenhal, 1810				x		
Cytheropteron paralatissimum Swain 1963	X		X					Elaphrus sibiricus Motschulsky, 1846				X		
Cytheropteron pseudomontrosiense								Elaphrus cf. olivaceus LeConte, 1863				X		
Whatley & Manson 1979	x							Elaphrus lecontei Crotch, 1876				X		
Cytheropteron simplex								Elaphrus tuberculatus Mäklin, 1877		X	X	x		
Whatley & Manson 1979	1221							Elaphrus angusticollis F. Sahlberg, 1844				X		
Cytheropteron cf. subcircinatum Sars 1966	X			(20)				Dyschirius cf. varidens Fall 1910				x		
Cytheropteron tumefactum Lev. 1972			X	X				Miscodera arctica (Paykull, 1798)				X		
Cytheropteron sp. 1 Cytheropteron sp. 2		X	X	x				Patrobus stygicus Chaudoir, 1871 Asaphidion alaskanum Wickham 1919				X		
Cytheropteron sp. 3			x	^				Bembidion levettei Casey 1918				x		
Cytheropteron sp. 4			,,,	x				Bembidion alaskense Lindroth 1962				x		
Cytheropteron sp. 5				X				Bembidion cf. velox (Linnaeus, 1761)		X		x		
Cytheropteron sp. 6			X					Bembidion cf. lapponicum Zetterstedt, 1828				X		
Cytheropteron sp. 7	X							Bembidion cf. balli Lindroth 1962				x		
Cytheropteron sp. 8	x		X					Bembidion cf.vitiosum						
Cytheropteron sp. 9	x		X					Gemminger & Harold, 1868				x		
Elofsonella neoconcinna Bassiouni 1965	X							Bembidion dyschirinum LeConte, 1861		X		X		
Eucythere? sp.	X		1000					Bembidion lampros Herbst, 1784		1235	- 5%	X		
Finmarchinella angulata (Sars, 1866)			X					Bembidion of difficile (Motochylely, 1844)		X	X	X		
Heterocyprideis fascis (Brady & Norman, 1889)	v							Bembidion cf.difficile (Motschulsky, 1844) Bembidion cf.arcticum Lindroth 1963		v		X		
Heterocyprideis sorbyana (Jones, 1857)	X	X	X	X				Bembidion planatum LeConte, 1848		X		X		
Jonesia sp.	^	^	X	^				Bembidion cf. planiusculum				^		
Krithe cf. glacialis Brady, Crosskey			-53					Mannerheim, 1843		X		X		
& Robertson, 1874		X						Bembidion cf. gebleri Gebler, 1833		x		x		
Krithe sp.			X					Bembidion salebratum LeConte, 1848				x		
Leptocythere sp.				\mathbf{x}				Bembidion cf. mckinleyi Fall 1926				x		
Loxoconchai? sp. 1			X					Bembidion cf. lenae Csiki 1928		X				
Loxoconchai? sp. 2			X					Bembidion cf. grapii Gyllenhal, 1827				x		
Palmenella limicola (Norman, 1865)			X					Bembidion cf. yukonum Fall 1926		X		X		
Palmoconcha venepidermoidea (Swain 1963)		X	X	X				Bembidion cf. bimaculatum Kirby, 1837				X		
Paracyprideis pseudopunctillata Swain 1963			X	x				Bembidion cf. sordidum Kirby, 1837		X	X	X		
Paracytheridea sp.			X					Pterostichus stygicus Say, 1823				X		
Pontocythere sp. Pterologa venenuncta Swain 1963			X					Pterostichus nigrita (Paykull, 1790) s.l. Pterostichus cf. corvinus Dejean, 1828				X		
Pteroloxa venepuncta Swain 1963			X					Pterostichus cf. cardicalis Say, 1823				X		
								orronno c.i. ommanio otty, 1020						

Members and units	A	B1	B2	В3	1)	2)	i	Members and units	A	B1	B2	В3	1)	2)
Pterostichus cf. arcticola Chaudoir, 1868				x				Byrrhidae						
Pterostichus cf. planus J. Sahlberg, 1887 Pterostichus cf. pinguedineus				X				Simplocaria cf. metallica (Sturm, 1807) Simplocaria cf. elongata J. Sahlberg 1903				X		
Eschscholtz, 1823				x				Simplocaria basalis J. Sahlberg 1903				X		
Pterostichus riparius Dejean, 1829				x				Morychus cf. aeneus (Fabricius, 1775)				x		
Pterostichus brevicornis Kirby, 1837		x		x				Arctobyrrhus subcanus (LeConte, 1878)				x		
Pterostichus vermiculosus Ménétries, 1851			X	X				Curimopsis cf. moosilauke Johnson 1986 Derodontidae				X		
Pterostichus cf. agonus Horn, 1880 Pterostichus haematopus Dejean, 1831				X				Laricobius cf. caucasicus Rost, 1893				x		
Agonum cf. consimile Gyllenhal, 1810				X				Anobiidae						
Agonum cf. exaratum Mannerheim, 1853				X				Cacotemnis cf. carinatus (Say, 1823)				X		
Amara cf. apricaria (Paykull, 1790)				X				Coccinellidae	8					
Amara cf. glacialis Mannerheim, 1853 Amara cf. quenseli (Schönherr, 1806)				X				Calvia quatuordecimguttata (Linnaeus, 1758) Myrrha octodecimguttata (Linnaeus, 1758)				X		
Amara cf. brunnea (Gyllenhal, 1810)				x				Colydiidae				15550		
Amara cf. pseudobrunnea Lindroth 1968				x				Orthocerus clavicornis (Linnaeus, 1758)				x		
Chlaenius cf. interruptus Horn, 1876				X				Chrysomelidae						
Dromius cf. angusticollis J. Sahlberg, 1880 Noteridae				X				Hydrothassa cf. hannoveriana (Fabricius, 1775)				X		
Noterus crassicornis (Müller, 1776)				?				Chrysomela populi Linnaeus, 1758				x		
Dytiscidae								Curculionidae						
Hydroporus cf. morio Aubé, 1838				X				Cyriophthalmus variegatus				~		
Hydroporus cf. striola Gyllenhal, 1827 Oreodytes cf. sanmarkii (Sahlberg, 1826)				x				(Motschulsky, 1846) Sitona cf. ovipennis Hochhuth, 1851				x		
Oreodytes alpinus (Paykull, 1798)/laevis								Grypus equiseti (Fabricius, 1775)			X	x		
Kirby, 1837			X	X				Grypus cf. brunneirostris (Fabricius, 1792)				x		
Agabus cf. affinis (Paykull, 1798)				X				Notaris cf. acridulus (Linnaeus, 1758)				x		
Agabus clavicornis Sharp, 1882/serricornis Paykull, 1799				x				Dorytomus cf. imbecillus Faust, 1882 Pseudostyphlus pillumus (Gyllenhal, 1836)				x		
Agabus bifarius (Kirby, 1837)				x				Anoplus cf. plantaris (Naezen, 1794)				x		
Agabus cf. anthracinus Mannerheim, 1852				X				Rhyncolus cf. brunneus Mannerheim, 1843				x		
Ilybius vittiger (Gyllenhal, 1827)				X				Magdalis cf. violacea (Linnaeus, 1758)				x		
Hydrophilidae Helophorus cf. khnzoriani Angus 1970				~				Lepyrus cf. arcticus Paykull, 1792 Litodactylus leucogaster (Marsham, 1802)				X		
Helophorus tuberculatus Gyllenhal, 1808				X				Micrelus cf. ericae (Gyllenhal, 1813)				x		
Megasternum obscurum (Marsham, 1802)				?				Scolytidae						
Leiodidae								Tomicus piniperda (Linnaeus, 1758)				x		
Agaricophagus cephalotes Schmidt, 1841 Anisotoma cf. castanea (Herbst, 1792)				X				Scolytus piceae (Swaine 1934) Trypophloeus cf. bispinulus Eggers 1927				X		
Silphidae				^				HYMENOPTERA				^		
Thanatophilus baicalicus Motschulsky, 1860				X				Siricidae						
Heterosilpha ramosa (Say, 1823)				X				Urocerus cf. gigas (Linnaeus, 1758)				X		
Agyrtidae Pteroloma forsstromii (Gyllenhal, 1810)		x		x				Formicidae Camponotus cf. herculeanus (Linnaeus, 1758	1			x		
Staphylinidae		^		^				DIPTERA	Š.			~		
Stenus melanarius Stephens, 1833				X				Chironomidae						
Stenus cf. canaliculatus Gyllenhal, 1827				X				Corynocera ambigua Zetterstedt, 1840				x		
Stenus vinnulus Casey, 1884 Stenus assequens Rey, 1884		x		X				TRICHOPTERA Hydropsychidae						
Stenus hyperboreus J. Sahlberg, 1876		^		X				Arctopsyche ladogensis (Kolenati, 1859)				x		
Stenus cf. carbonarius Gyllenhal, 1827				x				Hydropsyche nevae Kolenati, 1858				x		
Stenus pubescens Stephens, 1843		X		1200				Phryganeidae				1200		
Stenus cf. pinguis Casey, 1884 Stenus sordidus Puthz 1988				X				Agrypnia pagetana Curtis, 1835 Agrypnia straminea Hagen, 1873				X		
Stenus cf. mammops Casey, 1884				X				Banksiola cf. crotchi Banks 1944				X		
Stenus scrupeus Casey, 1884				x				Brachycentridae						
Stenus(*) n. sp.?		X		x				Brachycentrus americanus Banks, 1899				X		
Kalissus nitidus LeConte, 1874 Pycnoglypta cf. lurida (Gyllenhal, 1813)		X		X				Limnephilidae Apatania crymophila McLachlan, 1880				x		
Micralymma cf. brevilingue Schiödte, 1845		^		x				Apatania cf. nigra Walker, 1852				X		
Olophrum boreale (Paykull, 1792)				x				Halesochila taylori (Banks 1904)				x		
Olophrum consimile (Gyllenhal, 1810)				x				Dicosmoecus obscuripennis Banks 1938				x		
Olophrum cf. rotundicolle (Sahlberg, 1830) Eucnecosum cf. tenue (LeConte, 1863)				X				HEMIPTERA Pentatomidae						
Eucnecosum cf. brunnescens (J. Sahlberg, 187	71)			X	x			Eusarcoris punctatus (Linnaeus, 1758)				X		
Eucnecosum n.sp?*	-/							Drepanosiphidae						
Acidota quadrata (Zetterstedt, 1838)				X				Chaitophorus cf. salijaponicus				Jugar.		
Coryphium angusticolle Stephens, 1834 Bledius cf. litoralis Heer, 1839				X				Mordvilko 1929				X		
Bledius cf. arcticus J. Sahlberg, 1890		x		X				MOLLUSCS (Símonarson et al. 1998)						
Bledius cf. talpa (Gyllenhal, 1810)				X				Margarites sp.			X			
Tachyporus cf. rulomus Blackwelder 1936		x						Pseudosetia turgida (Jeffreys, 1870)		27	x			
Tachinus elongatus Cyllenbal, 1810		X		v				Boreocingula globula (Møller, 1842) Alvania sp.		X	X			
Tachinus elongatus Gyllenhal, 1810 Scarabaeidae				X				Rissoa parva (da Costa, 1778)			X			
Aegialia terminalis Brown 1931				x				Trichotropis bicarinata (Sowerby, 1825)				x		
Cantharidae								Euspira pallida (Broderip & Sowerby, 1829)		X	x	x		
Podabrus cf. alpinus (Paykull, 1798) Elateridae				X				Lunatia sp. Natica affinis (Gmelin, 1790)		~	X	~		
Hypnoidus rivularius Gyllenhal, 1808				x				Natica affinis (Ginelli, 1790) Natica sp.		x	x	x		x
				HE				. Zxovanad505. I. 6%		1371	4786	SEC. 1993		×300

Members and units	A	B1	B2	B3	1)	2)
Trophon truncatus (Ström, 1767)				x		
Colus sp.				x		
Buccinum cf. undatum Linné, 1758			x	x		
Buccinum spp.			X	^		
Admete viridula (Jay, 1839)			X			
Oenopota decussata (Couthouy, 1839)		x	X	x		
Oenopota reticulata (Brown, 1827)		x	x	^		
Oenopota nobilis (Møller, 1842)		X	^			
Oenopota spp.		X	~			
			X			
Retusa obtusa (Montagu, 1803)		X	X			
Cylichna alba (Brown, 1827)			X			
Cylichna occulta (Mighels & Adams, 1841)		X	X			
Cylichna sp.		X	X			
Nucula nucleus (Linné, 1758)		X	X			
Nuculoma tenuis (Montagu, 1808)		X	X			
Nuculana pernula (Müller, 1779)				X		
Portlandia arctica (Gray, 1824)	X	X	X	X		X
Yoldiella fraterna Verrill & Bush, 1898		X	X			
Yoldiella intermedia (M. Sars, 1865)			X	X		
Bathyarca glacialis (Gray, 1824)		X	X			X
Mytilus edulis Linné, 1758			X			
Musculus niger (Gray, 1824)	X		X			
Arctinula greenlandica (Sowerby, 1842)	X			X		X
Astarte borealis (Schumacher, 1817)		X	X	x	X	X
Astarte elliptica (Brown, 1827)		X	X			
Astarte soror (Dall 1903)			X			
Astarte montagui (Dillwyn, 1817)	X	X		x	x	
Arctica islandica (Linné, 1767)					x	
Axinopsida orbiculata (G.O. Sars, 1878)			X			
Thyasira gouldi (Philippi, 1845)			x			
Montacuta dawsoni Jeffreys, 1863			X			
Serripes groenlandicus (Mohr, 1786)		X	x	X	X	
Clinocardium ciliatum (Fabricius, 1780)		X	X			
Macoma calcarea (Gmelin, 1790)		x	x			
Macoma balthica (Linné, 1758)		X	x			
Macoma moesta (Deshayes, 1855)						
Cyrtodaria kurriana Dunker, 1862		X	X	x	X	X
Hiatella arctica (Linné, 1767)		x	x	x	x	x
Mya truncata Linné, 1758			X	X	x	
Pandora glacialis Leach, 1819		X	X	^		
Cochlodesma sp.						
VERTEBRATES (Repenning et al. 1987,						
Fredskild & Røen 1982)						

Gasterosteus aculeatus Linné

Hypolagus sp*.,

Appendix 2

Strontium isotopes in molluscs from Kap København

Twenty-five bivalve shells from The Kap København Formation were analyzed for strontium isotopic composition (Table 2). The shells were first examined by X-ray diffraction (XRD) and only samples containing pure aragonite were used for isotopic analyses (detection level for calcite is about 1%). They were then cleaned in ultrapure water in an ultrasonic bath to avoid contamination from detrital material. Strontium isotopes were analyzed at the Danish Center for Isotope Geology following the procedure described by Israelson & Buchardt (1999). As a control, one recent sample (57512-1) taken offshore from Kap København was also analyzed and its 87Sr/86Sr ratio of 0.70918 is indistinguishable from present day seawater 87Sr/86Sr. The fossil shells have 87Sr/86Sr ratios between 0.70911 and 0.71014.

The seawater ⁸⁷Sr/⁸⁶Sr ratio has increased since the Pliocene. Farrell et al. (1995) constructed a reference curve based on Sr isotope values of foraminifers from seven well-dated deep sea drill cores, which cover the time interval from 0 to 6 ma. The data fit a fifth-order polynomial equation that enables age determination of marine carbonate samples with known ⁸⁷Sr/⁸⁶Sr values. A lower than present day seawater isotopic ratio is therefore an age indicator, whereas a higher than present day ⁸⁷Sr/⁸⁶Sr ratio indicates that the molluscs lived in waters influenced by continental run-off (Israelson & Buchardt 1999). A less likely explanation for higher than present day ⁸⁷Sr/⁸⁶Sr ratios could be that the shells incorporated detrital particles in their shells that could not be removed by cleaning

The lowest ratios measured in this study were 0.70911 (56862 and 57508, Table 2). An Sr isotope age for this value, 1.75 ma +1.6 -0.7 ma, can be calculated using the 87 Sr/ 86 Sr vs age equation with error limits of $\pm 19 \times 10^{-6}$ from the fifth-order fit of the reference curve of Farrell et al. (1995), and $\pm 15 \times 10^{-6}$ uncertainties on measured samples from this study. This very imprecise estimate must be considered a minimum age since some contamination by runoff water is probable, and in general agreement with other results. (The positive and negative uncertainties are not the same due to the non-linear nature of the Sr isotope reference curve).

Most samples have ⁸⁷Sr/⁸⁶Sr values higher than present day seawater, between 0.70922 and 0.71014. This probably indicates that the shells lived in brackish water, as suggested also by the benthic faunas. The strontium isotopic composition of brackish water is controlled by the Sr concentration and isotopic

composition of the fresh water component (Israelson & Buchardt 1999). Since nothing is known about the fossil drainage system, it is not possible to determine the salinity in which the bivalves lived. However, most river waters have much lower Sr concentrations than seawater and brackish water will normally be totally dominated by seawater Sr.

The list below shows $^{87}Sr/^{86}Sr$ ratios normalized to an NBS987 value of 0.710248. Precision on the strontium isotope ratios is $\pm15\times10^{-6}$

Locality	Member/unit	Species	87Sr/86Sr
33	allochthonous	Arctica islandica	0.70936
33	allochthonous	Astarte borealis	0.70923
51	allochthonous	Astarte borealis	0.70944
59	allochthonous	Astarte borealis	0.71014
59	allochthonous	Astarte borealis	0.70911
48	B1/B2	Astarte sp.	0.70944
48	B1/B2	Astarte sp.	0.70949
3	B2	Cyrtodaria kurriana	0.70924
68	B2	Macoma balthica	0.70929
72	B2	Astarte borealis	0.70911
72	B2	Astarte borealis	0.70913
72	B2	Astarte borealis	0.70948
75	B2	Astarte borealis	0.70914
128	B3	Macoma balthica	0.70966
128	B3	Serripes groenlandicus	0.70942
128	B3	Astarte borealis	0.7093
128	B3	Astarte borealis	0.70925
128	В3	Astarte borealis	0.70926
128	B3	Astarte borealis	0.70975
128	B3	Astarte borealis	0.70916
128	B3	Astarte borealis	0.70922
128	B3	Astarte borealis	0.70925
	Kap Rigsdagen	Astarte borealis	0.70927
	recent	Astarte borealis	0.70918